

# **TOPOGRAPHIC MAP**

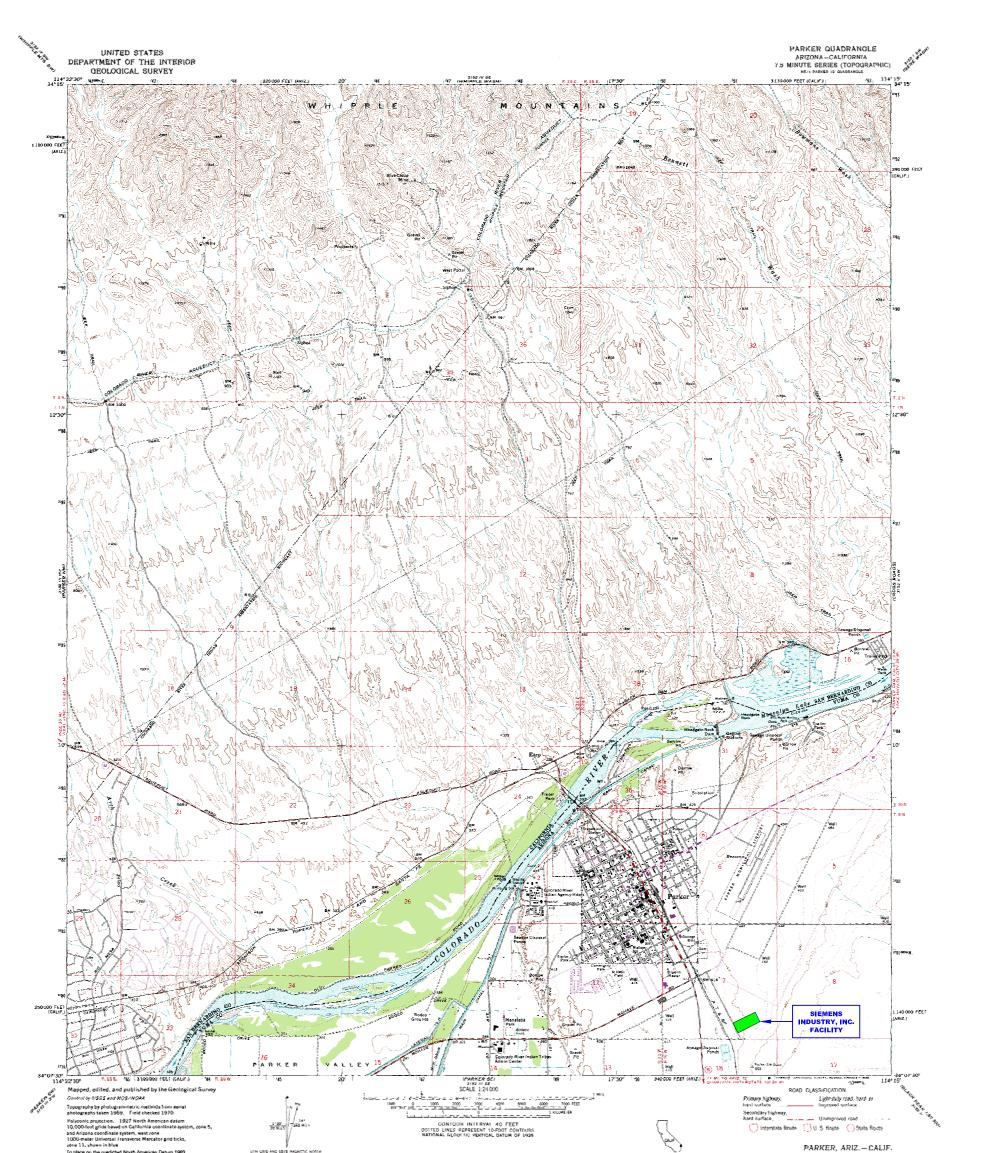
## FLOOD INSURANCE MAP FOR THE COLORADO RIVER INDIAN RESERVATION

# PERIPHERAL LAND USE STUDY DIAGRAM FOR THE COLORADO RIVER INDIAN TRIBE LANDS

# WIND ROSE

# LEGAL BOUNDARIES

Revision 1 April 2012



To place on the predicted North American Detum 1983 move the projection lines 72 meters east as shown by dashed corner ticks

UTH GRID AND 1975 HAGHETIC NORTH DECUMATION AT CENTER OF SHEET

מנב נסכאדומא

NE/4 PARKEN 15 QUADRANULE 34114-83-11-024

Where omitted, land lines have not been established

THIS MAP COMPLIES WITH NATIONAL MAP ACCURACY STANDARDS FOR SALE BY U.S. GEOLOGICAL SUMWER, DEVICER, COLORADO 50225, OR RESTON, VIRGINIA 22092 A FOLLOR DESCRIBING TOFORGRAPHIC MAPS AND SAMERIS IS AVAILABLE FOR REDUTSI

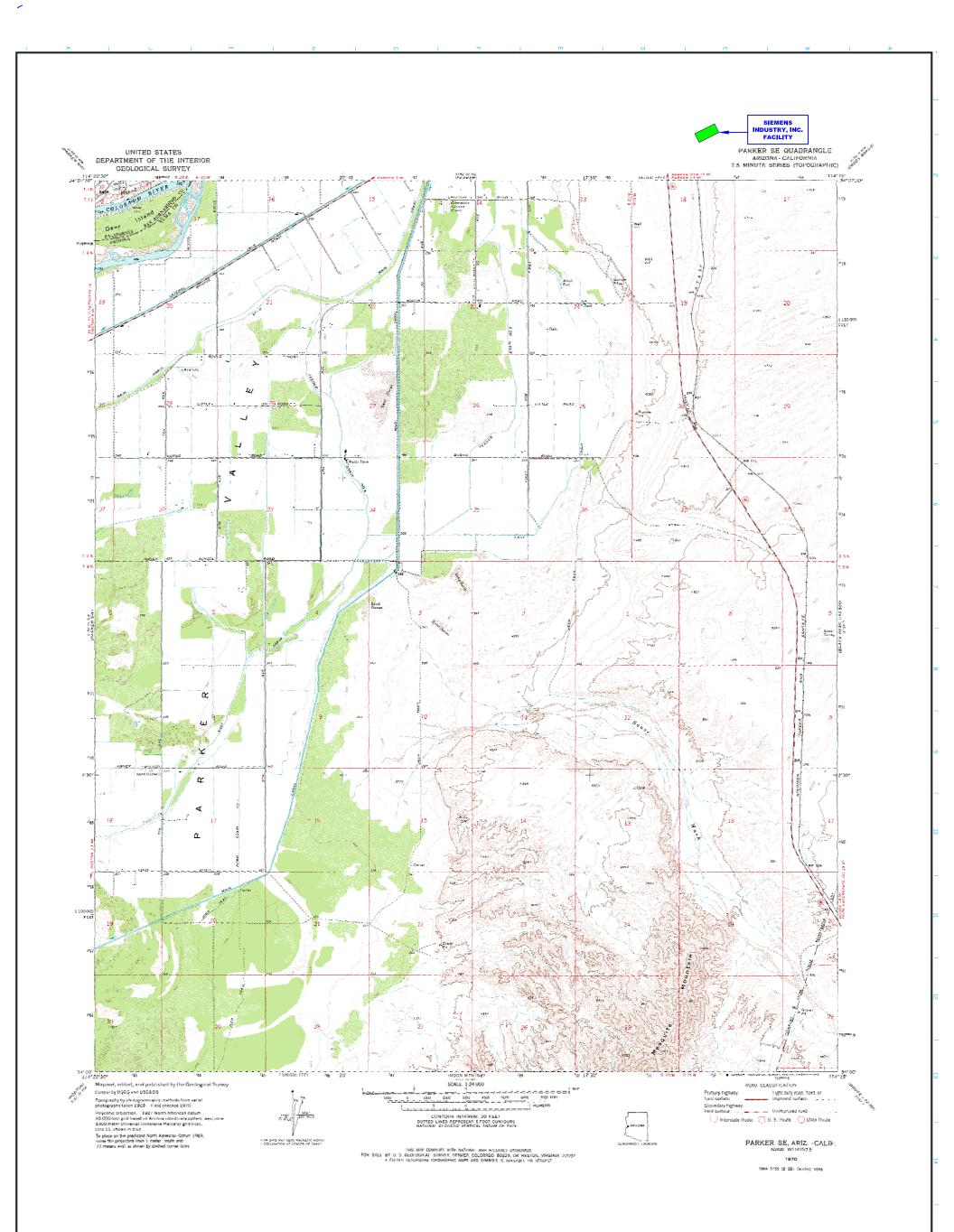
shown in purple compiled by the Geological Survey from tographs taken 1975. This information not field checked

1970 PHOTOREVISED 1975 DMA 3133 HI NG-SATATIPS VIKES

### NOTES:

- 1. SEE ATTACHED SIEMENS INDUSTRY, INC. DRAWING D-14789-02 FOR DETAILED LOCATION OF S01, S02, AND X03.
- 2. THERE ARE NO INJECTION WELLS ASSOCIATED WITH THIS FACILITY.
- THERE ARE NO SPRINGS, DRINKING WATER WELLS, NOR SURFACE WATER BODIES LOCATED WITHIN  $1/4\ \text{MILE}$  OF THIS FACILITY. 3.

|    |     |         |  |       |       |  | LOCATIO | SIEM<br>DUSTR | Y, INC.             | SIEMENS INDUSTRY, INC.<br>Parker, AZ  |
|----|-----|---------|--|-------|-------|--|---------|---------------|---------------------|---|
|    |     |         |  |       |       | PLOT SCALE: AS NOTED<br>DO NOT SCALE DRAWING           |         |               | AHAR ST.<br>Z 85344 |   |
|    | Т   |         |  |       |       | THIS DRAWING IS THE PROPERTY                           | PROJEC  |               |                     | U.S.G.S. SURVEY – PARKER, AZ  |
|    |     |         |  |       |       | OF SIEMENS AND CANNOT BE<br>REPRODUCED OR DELIVERED TO | DRAWN:  | JBE           | 1/22/07             | TOPOGRAPHIC MAP   |
| 1  | 1 3 | 3/15/12 | NAME CHANGED TO SIEMENS INDUSTRY, INC. | JBE   | KEM   |  | CHK'D:  | KEM           | 1/22/07             |   |
| RE | :v. | DATE    | REVISION DESCRIPTION                   | DRAWN | CHK'D | INDUSTRY, INC.   | ENG'R:  |               |                     | $\begin{array}{c c} DWG No.  C-100604 & SHEET No.  1 \text{ of } 2 & REV.  1 \end{array}$ |

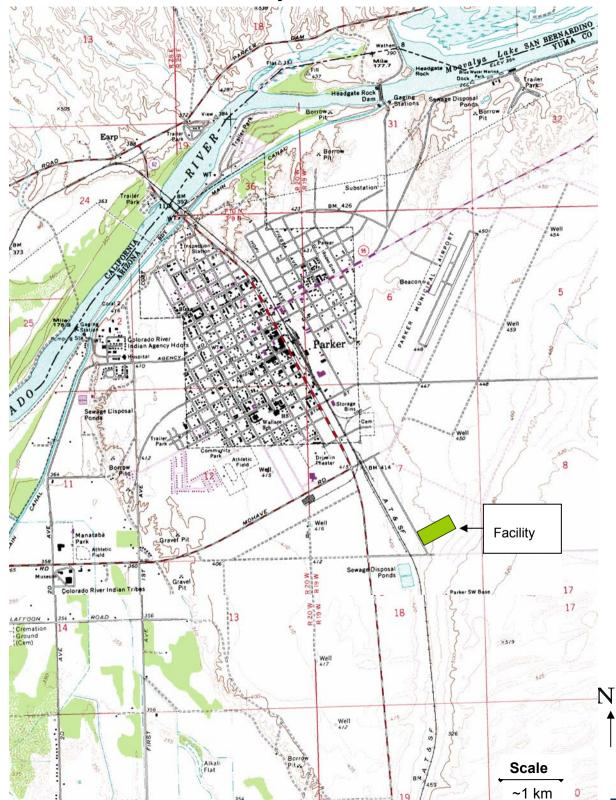


### NOTES:

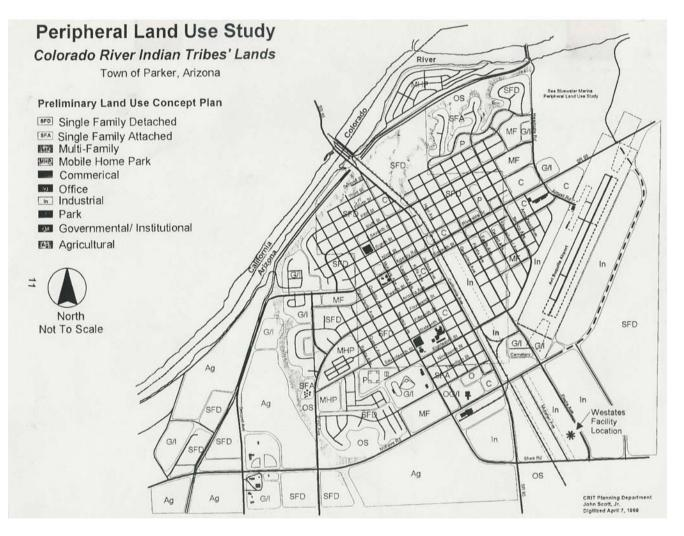
- 1. SEE ATTACHED SIEMENS WATER TECHNOLOGIES CORP. DRAWING D-14789-02 FOR DETAILED LOCATION OF S01, S02, AND X03.
- 2. THERE ARE NO INJECTION WELLS ASSOCIATED WITH THIS FACILITY.
- 3. THERE ARE NO SPRINGS, DRINKING WATER WELLS, NOR SURFACE WATER BODIES LOCATED WITHIN 1/4 MILE OF THIS FACILITY.

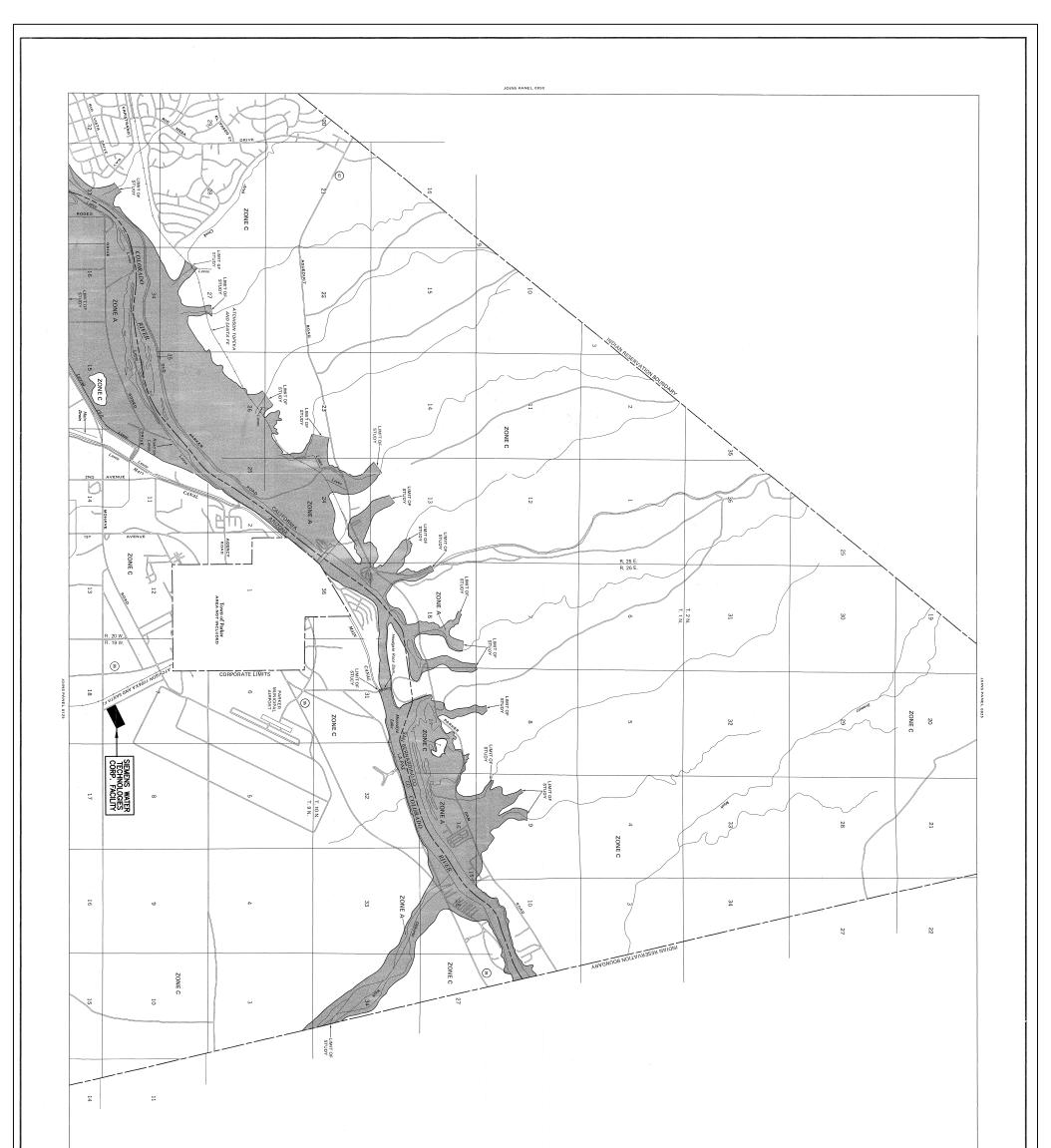
|    |     |         |  |       |       |   |  | IN     | 0500 MITTALIAD OT |         | SIEMENS INDUSTRY, INC.<br>Parker, AZ      |
|----|-----|---------|--|-------|-------|---|--|--------|-------------------|---------|---|
| _  |     |         |  |       |       |   | PLOT SCALE: AS NOTED<br>DO NOT SCALE DRAWING           | PARI   | (ER, A            | Z 85344 | ITTLE:<br>U.S.G.S. SURVEY - PARKER SE, AZ |
|    |     |         |  |       |       |   | THIS DRAWING IS THE PROPERTY                           | PROJEC |                   |         |   |
|    |     |         |  |       |       |   | OF SIEMENS AND CANNOT BE<br>REPRODUCED OR DELIVERED TO | DRAWN: | JBE               | 1/22/07 | TOPOGRAPHIC MAP                           |
|    | 1   | 3/15/12 | NAME CHANGED TO SIEMENS INDUSTRY, INC. | JBE   | KEM   | 1 |  | CHK'D: | KEM               | 1/22/07 |   |
| RE | EV. | DATE    | REVISION DESCRIPTION                   | DRAWN | CHK'D |   | INDUSTRY, INC.   | ENG'R: |                   |         | DWG No. C-100604 SHEET No. 2 of 2 REV. 1  |


### **Facility Location**

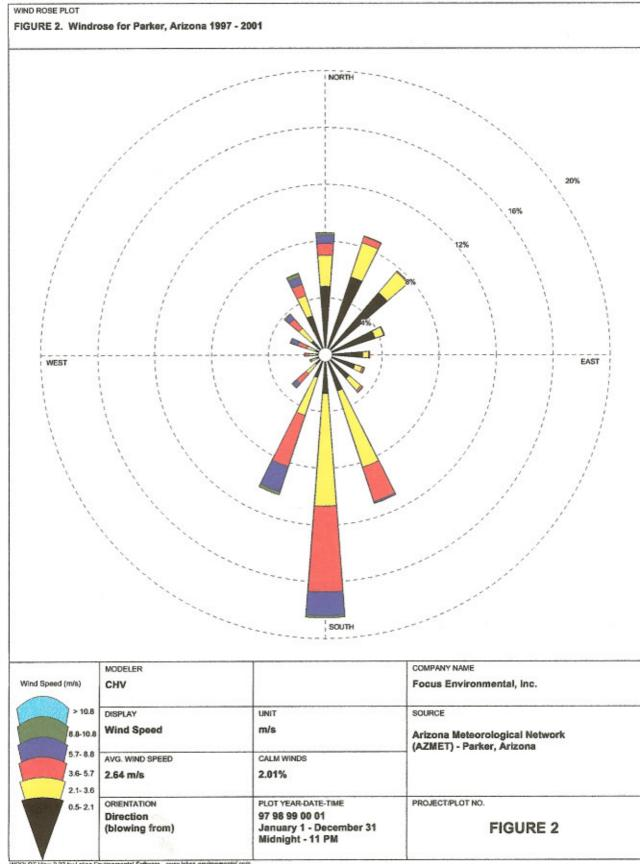



## Peripheral Land Use Study: Colorado River Indian Tribes Lands











COLORADO RIVER INDUSTRIAL FARK DELING PART OF SECTION 7, TON, RIOW GILA, SALT RIVER PASE MERIDIAN COLORADO RIVER INDIAN RESERVATION

Starting from the intersection point of Mohave Road and Mutahar Street, existing survey monuments, Thence S27.11'.37"E; 2615.12 feet. Thence N62.49'.23"E, 50.00 feet to the Northwest corner Lot 13, and point of beginning. Thence N62.49'.23"E, 150.00 feet, to the Northeast corner Lot 13. Thence S27.11'.37"E, 200.00 feet to the Southeast corner Lot 13. Thence S27.11'.37"E, 200.00 feet to the Southeast corner Lot 14, Thence S62.49'.23"W, 150.00 feet to the Southeast corner Lot 14. Thence N27.11'.37"W, 200.00 feet, along road right away, to the Northwest corner Lot 14. Thence N27.11'.37"W, 200.00 feet, along right away, to point of beginning. The area contains a calculated area of 1.38 acres.

Thence from the Northeast corner Lot 13, N62.49'.23"E, 939.00 feet, to the Northeast corner, 8.62 acre lot. Thence S27.11'.37"E, 400 feet to the Southeast corner, 8.62 acre Lot. Thence S62.49'.23"W, 939.00 feet to the Southeast corner, Lot 14. The area contains a calculated area of 8.62 acres.

Thence from the Northcast corner Lot 13, soil sample number 3, bears N75.27'.59"E, 562.95 feet. Soil sample number 6 bears N78.12'.58"E, 318.20 feet.

Thence from the Northeast corner, 8.62 acre lot, soil sample number 4, bears N80.38'.55"W, 239.20 feet.

Thence from the Southeast corner Lot 14, soil sample number 2, bears N7.44'.59"E, 190.35 feet.

Thence from the Southwest corner Lot 14, soil sample number 1, bears N24.12'.28"E, 131.70 feet. Fire hydrant bears N20.30'.06"W, 28.60 feet.

Thence from the Northwest corner Lot 14, soil sample number 5, bears N29.48'.NO"E, 65.30 feet. -

FNGINEER"S CERTIFICATE: I certify that I have examined this plot of the Survey and found that it confirms with the data from which it was drawn and that I am satisfied the map is technically correct.

Guifan Fishin \_\_\_\_

-arvicas