PERMIT ATTACHMENT

APPENDIX II

TOPOGRAPHIC MAP

FLOOD INSURANCE MAP FOR THE COLORADO RIVER INDIAN RESERVATION

PERIPHERAL LAND USE STUDY DIAGRAM FOR THE COLORADO RIVER INDIAN TRIBE LANDS WIND ROSE LEGAL BOUNDARIES

This document was not altered from the April 2016 Application.

September 2018

APPENDIX II

TOPOGRAPHIC MAP

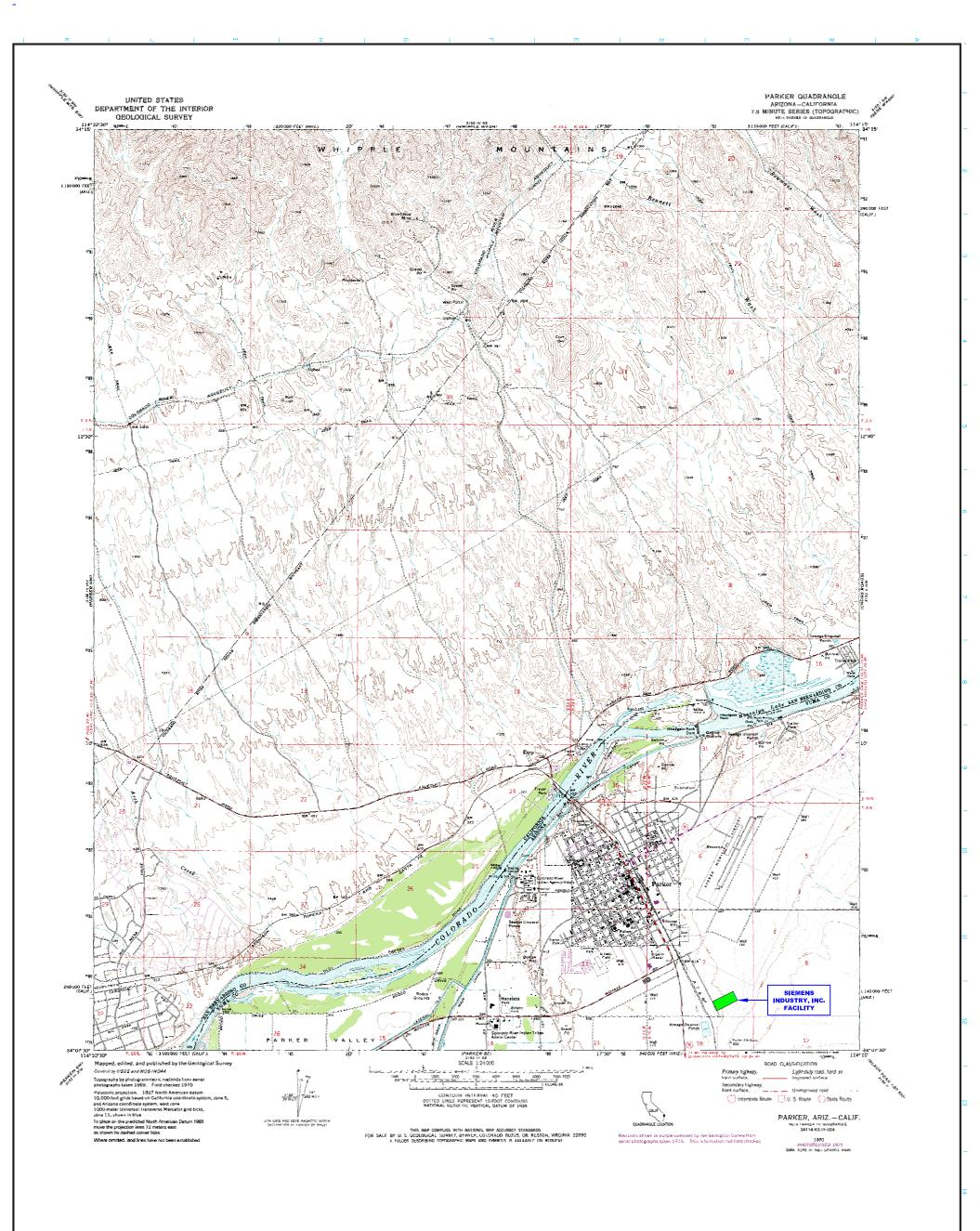
FLOOD INSURANCE MAP FOR THE COLORADO RIVER INDIAN RESERVATION

PERIPHERAL LAND USE STUDY DIAGRAM FOR THE COLORADO RIVER INDIAN TRIBE LANDS

WIND ROSE

LEGAL BOUNDARIES

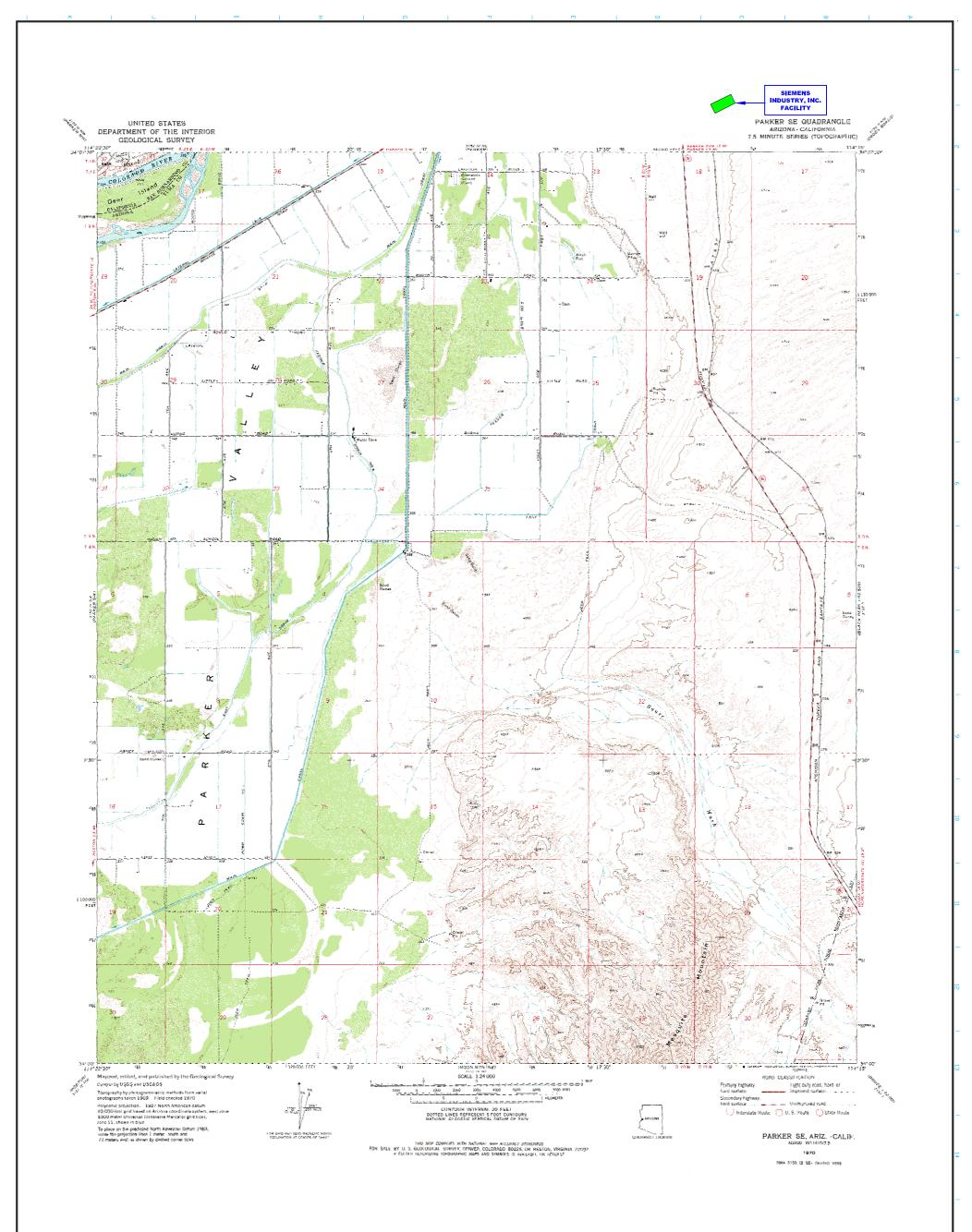
Revision 1 April 2012



NOTES:

- 1. SEE ATTACHED SIEMENS INDUSTRY, INC. DRAWING D-14789-02 FOR DETAILED LOCATION OF S01, S02, AND X03.
- 2. THERE ARE NO INJECTION WELLS ASSOCIATED WITH THIS FACILITY.
- THERE ARE NO SPRINGS, DRINKING WATER WELLS, NOR SURFACE WATER BODIES LOCATED WITHIN 1/4 MILE OF THIS FACILITY.

P							CUSTOMER: SIEMENS INDUSTRY, INC. LOCATION: 2523 MUTAHAR ST.			SIEMENS INDUSTRY, INC. Parker, AZ				
						PLOT SCALE: AS NOTED				TITLE:				
				DO NOT SCALE DRAWING	PARKER, AZ 85344				U.S.G.S. SURVEY - PARKER, AZ					
								PROJECT No.				ŕ		
							OF SIEMENS AND CANNOT BE REPRODUCED OR DELIVERED TO	DRAWN:	JBE	1/22/07		TOPOGRAPHIC MAP		
	1	3/15/12	NAME CHANGED TO SIEMENS INDUSTRY, INC.	JBE	KEM		OTHERS WITHOUT THE EXPRESS WRITTEN PERMISSION OF SIEMENS	CHK'D:	KEM	1/22/07				
	REV.	DATE	REVISION DESCRIPTION	DRAWN	CHK'D	ENG'R		ENG'R:			DWG No.	C-100604	SHEET No. 1 of 2 REV. 1	

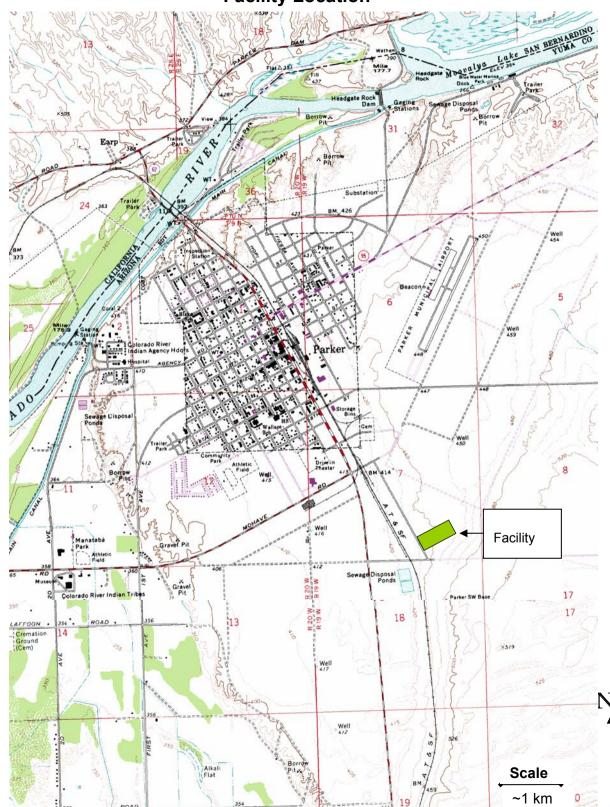


NOTES:

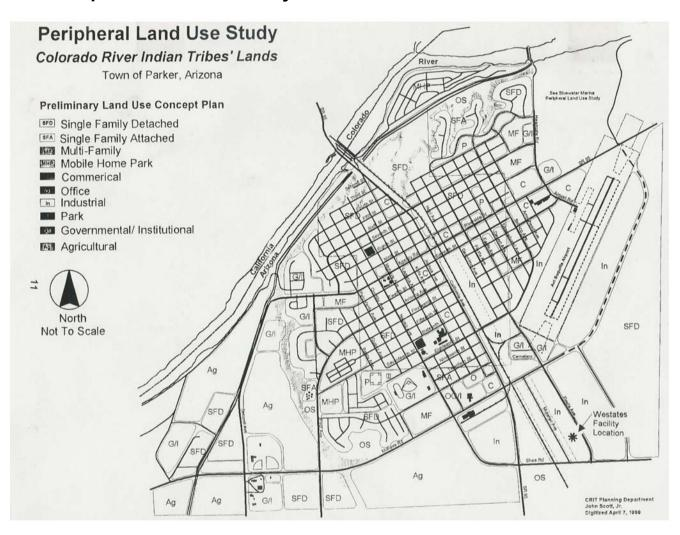
- 1. SEE ATTACHED SIEMENS WATER TECHNOLOGIES CORP. DRAWING D-14789-02 FOR DETAILED LOCATION OF S01, S02, AND X03.
- THERE ARE NO INJECTION WELLS ASSOCIATED WITH THIS FACILITY.
- 3. THERE ARE NO SPRINGS, DRINKING WATER WELLS, NOR SURFACE WATER BODIES LOCATED WITHIN 1/4 MILE OF THIS FACILITY.

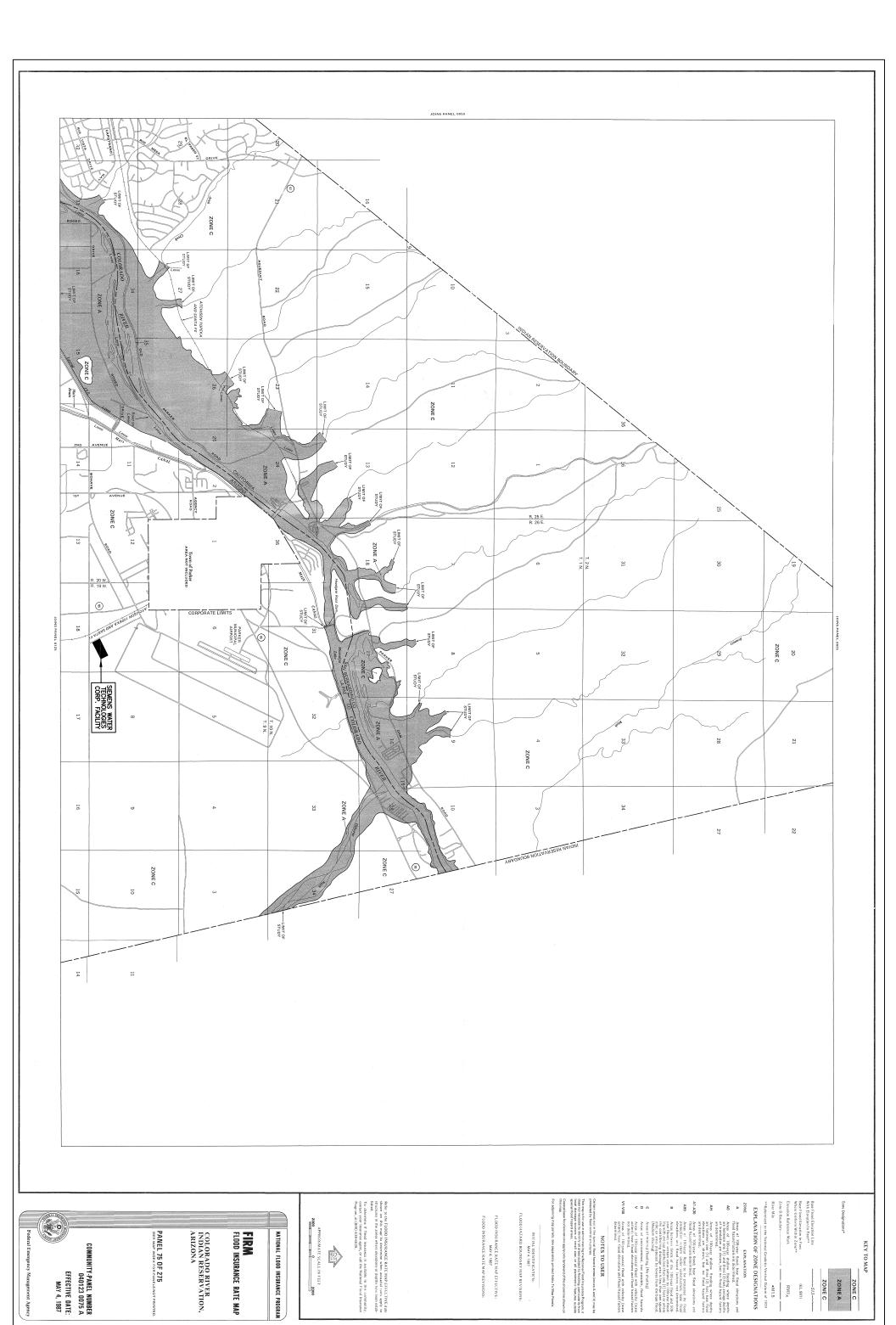
								CUSTOMER: SIEMENS INDUSTRY, INC. LOCATION: 2523 MUTAHAR ST.			SIEMENS INDUSTRY, INC. Parker, AZ			
						LOT SCALE: AS NOTED 2525 MUTAHAR ST. PARKER, AZ 85344				TITLE:				
							DO NOT SCALE DRAWING	PARKER, AZ 60044				U.S.G.S. SURVEY - PARKER SE, AZ		
-							THIS DRAWING IS THE PROPERTY	PROJECT No.		1	•			
							OF SIEMENS AND CANNOT BE REPRODUCED OR DELIVERED TO	DRAWN:	JBE	1/22/07	DWG No.	TOPOGRAPHIC MAP		
	1	3/15/12	NAME CHANGED TO SIEMENS INDUSTRY, INC.	JBE	KEM			CHK'D:	KEM	1/22/07				
	REV.	DATE	REVISION DESCRIPTION	DRAWN	CHK'D	ENG'R	INDUSTRY, INC.	ENG'R:				C-100604 SHEET No. 2 of 2 REV.	1	

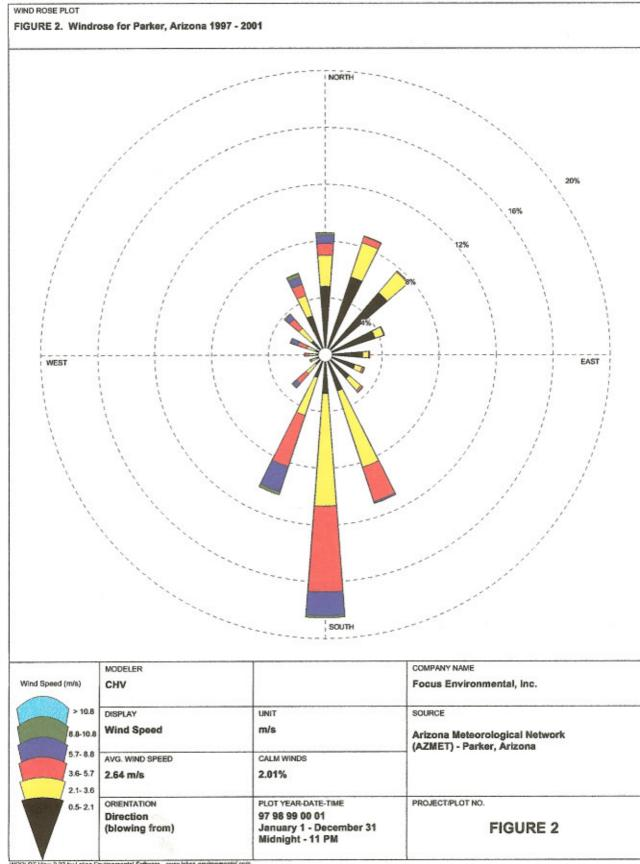
Facility Location




Peripheral Land Use Study: Colorado River Indian Tribes Lands









COLORADO RIVER INDUSTRIAL PARK BEING PART OF SECTION 7, TON, RIGW GILA, SALT RIVER PASE MERIDIAN COLORADO RIVER INDIAN RESERVATION

Starting from the intersection point of Mohave Road and Mutahar Street, existing survey monuments, Thence S27.11'.37"E; 2615.12 feet. Thence N62.49'.23"E, 50.00 feet to the Northwest corner Lot 13, and point of beginning. Thence N62.49'.23"E, 150.00 feet, to the Northeast corner Lot 13. Thence S27.11'.37"E, 200.00 feet to the Southeast corner Lot 13. Thence S27.11'.37"E, 200.00 feet to the Southeast corner Lot 14, Thence S62.49'.23"W, 150.00 feet to the Couthwest corner Lot 14. Thence N27.11'.37"W, 200.00 feet, along road right away, to the Northwest corner Lot 14. Thence N27.11'.37"W, 200.00 feet, along right away, to point of beginning. The area contains a calculated area of 1.38 acres.

Thence from the Northeast corner Lot 13, R62.49'.23"E, 939.00 feet, to the Northeast corner, 8.62 acre lot. Thence S27.11'.37"E, 400 feet to the Southeast corner, 8.62 acre lot. Thence S62.49'.23"W, 939.00 feet to the Southeast corner, Lot 14. The area contains a calculated area of 8.62 acres.

Thence from the Northeast corner Lot 13, soil sample number 3, bears N75.27'.59"E, 562.95 feet. Soil sample number 6 bears N78.12'.58"E, 318.20 feet.

Thence from the Northeast corner, 8.62 acre lot, soil sample number 4, bears N80.38'.55"W, 239.20 feet.

Thence from the Southeast corner Lot 14, soil sample number 2, bears N7.44'.59"E, 190.35 feet.

Thence from the Southwest corner Lot 14, soil sample number 1, bears N24.12'.28"E, 131.70 feet. Fire hydrant boars N20.30'.06"W, 28.60 feet.

Thence from the Northwest corner Lot 14, soil sample number 5, bears N29.48'. NO"E, 65.30 feet.

FNGINEER'S CERTIFICATE: I certify that I have examined this plot of the Survey and found that it confirms with the data from which it was drawn and that I am satisfied the map is technically correct.

Augustan Flatin